LEGEND Project Name: Mountain Valley Pipeline Project Building Date: 11/10/2015 Hardwood Location: Snidow Farm, Road Grave 400 Dry Bridge Road (Route 626), Pembroke, Marker Shurb Giles County, Virginia Pond Site No. 035-5116 Snidow Barn 5 Cemetery 日 Shed 6 Shed 7 Shed Ruin • Concrete Pumphouse Concrete Block Garage House Shed 1 Shed 2 035-5116 Stone Barn 1 Ruin Barn 2 Barn 3 Barn 4 Shed 3 Shed 4 Barn Ruin Shed 5 Not to Scale

Site Map of Snidow Farm (035-5116)



Snidow Farm (035-5116), 400 Dry Bridge Road (Route 626), View Southeast



Snidow Farm (035-5116), 400 Dry Bridge Road (Route 626), View South



Snidow Farm (035-5116), 400 Dry Bridge Road (Route 626), House and Shed 2, View Southwest



Snidow Farm (035-5116), 400 Dry Bridge Road (Route 626), Concrete Block Garage, View Southwest



Snidow Farm (035-5116), 400 Dry Bridge Road (Route 626), Concrete Block Garage, View Southeast



Snidow Farm (035-5116), 400 Dry Bridge Road (Route 626), Shed 2, View Southeast



Snidow Farm (035-5116), 400 Dry Bridge Road (Route 626), Barns 2 and 4, View Southeast



Snidow Farm (035-5116), 400 Dry Bridge Road (Route 626), Barns 2 and 4, View Southeast



Snidow Farm (035-5116), 400 Dry Bridge Road (Route 626), Barns 4 and 3 in Background, View Southwest



Snidow Farm (035-5116), 400 Dry Bridge Road (Route 626), Shed 3 and Barn Ruin, View South



Snidow Farm (035-5116), 400 Dry Bridge Road (Route 626), Shed Ruin and Cemetery on hill in background, View Southwest



Snidow Farm (035-5116), 400 Dry Bridge Road (Route 626), Pastures, View North



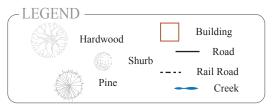
Snidow Farm (035-5116), 400 Dry Bridge Road (Route 626), Barn and Sheds on East side of Road, View Northwest

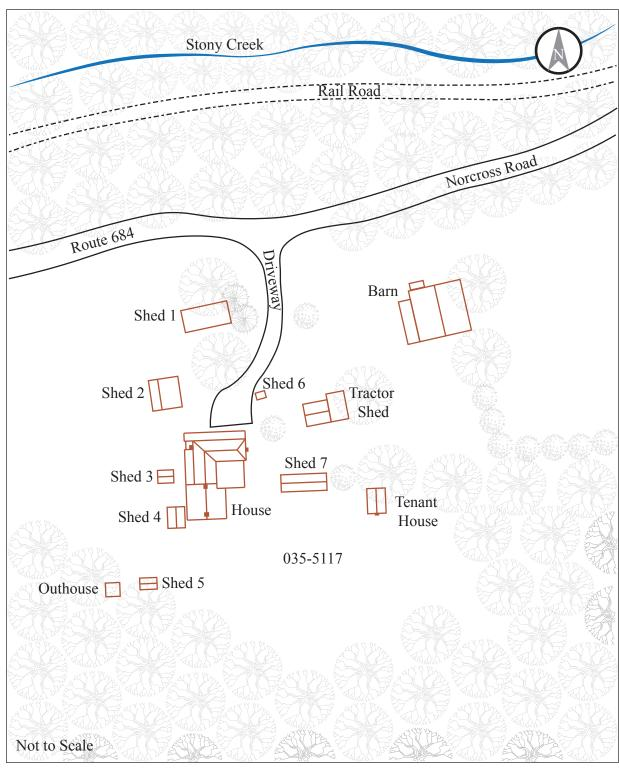
Project Name: Mountain Valley Pipeline Project

Date: 11/10/2015

Location: Masters House, 752 Norcross Road (Route 684), Pearisburg, Giles County, Virginia

Site No. 035-5117





Site Map of Masters House (035-5117)



Masters House (035-5117), 752 Norcross Road (Route 684), Setting, View South



Masters House (035-5117), 752 Norcross Road (Route 684), House and Sheds 2, 3, and 4, View Southeast



Masters House (035-5117), 752 Norcross Road (Route 684), Setting, View Southeast



Masters House (035-5117), 752 Norcross Road (Route 684), Tractor Shed, Sheds 6 and 7, and Tenant House, View South



Masters House (035-5117), 752 Norcross Road (Route 684), Shed 5 and Outhouse, View Southeast



Masters House (035-5117), 752 Norcross Road (Route 684), Rock Wall, View South



Masters House (035-5117), 752 Norcross Road (Route 684), Rail road Tracks, View South



Masters House (035-5117), 752 Norcross Road (Route 684), Rail Road Tracks, View North



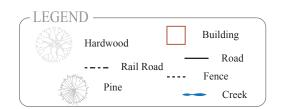
Masters House (035-5117), 752 Norcross Road (Route 684), Rail Road Tracks and Creek, View North

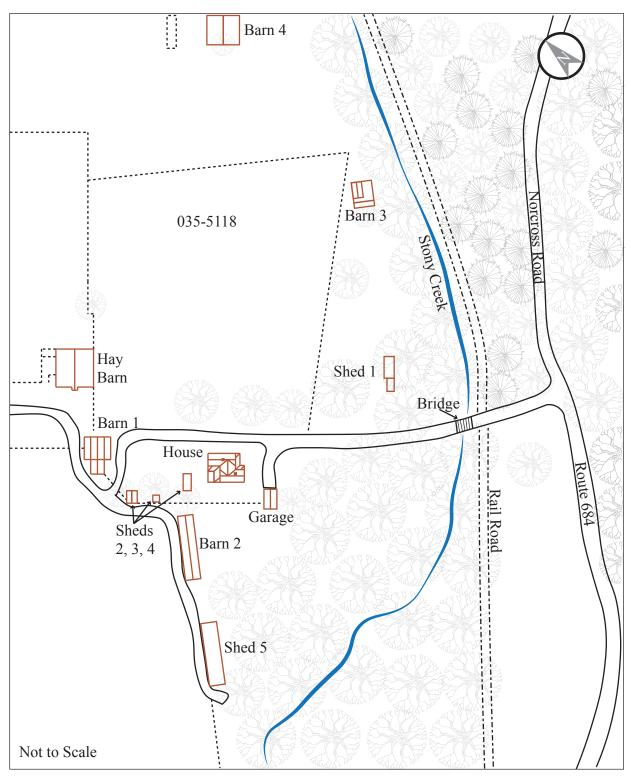
Project Name: Mountain Valley Pipeline Project

Date: 11/10/2015

Location: McDonald Place, 587 Norcross Road (Route 684), Ripplemead, Giles County, Virginia

Site No. 035-5118





Site Map of McDonald Place (035-5118)



McDonald Place (035-5118), 587 Norcross Road (Route 684), View North



McDonald Place (035-5118), 587 Norcross Road (Route 684), Setting, View North



McDonald Place (035-5118), 587 Norcross Road (Route 684), View Northwest



McDonald Place (035-5118), 587 Norcross Road (Route 684), Rail Road Tracks, View East